


Cambridge IGCSE[™]

GEOGRAPHY

Paper 4 Alternative to Coursework

INSERT



INFORMATION

- This insert contains additional resources referred to in the questions.
- You may annotate this insert and use the blank spaces for planning. **Do not write your answers** on the insert.

This document has 8 pages.

0460/42

February/March 2021

1 hour 30 minutes

Table 1.1 for Question 1

transect	in the CBD	2 km away from CBD	4km away from CBD
North	7.5	2.6	1.0
East	10.3	6.0	1.0
South	6.3	1.5	1.8
West	8.2	1.4	1.6

Average number of storeys at selected sites

Fig. 1.3 for Question 1

Environmental quality scoring sheet

feature	description	score
	No litter or vandalism	3
Litter and vandaliars	Small amount of litter or vandalism	2
Litter and vandalism	Litter or vandalism is common	1
	Litter or vandalism is widespread	0
	All vegetation is tidy and good quality	3
Variation (the constant and and a)	Some vegetation is tidy and good quality	2
Vegetation (trees and grass)	Little and/or poor quality vegetation	1
	No vegetation	0
	No derelict land	3
Develoption	Small area of derelict land	2
Derelict land	Large area of derelict land	1
	All land is derelict	0
		I
	Very quiet	3
N - 1	Quiet	2
Noise	Noisy	1
	Very noisy	0
	No smells or obvious air pollution	3
A in mall others	Few smells and/or obvious air pollution	2
Air pollution	Some smells and/or obvious air pollution	1
	Many smells and/or very obvious air pollution	0

Table 1.2 for Question 1

Environmental quality scores along the east transect from the CBD

feature	in the CBD	2 km from the CBD	4 km from the CBD
Litter and vandalism	2	3	1
Vegetation	2	3	1
Derelict land	3	2	0
Noise	1	2	1
Air pollution	2	3	1
Total score	10	13	4

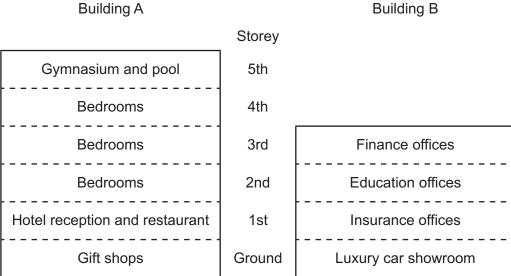
Table 1.3 for Question 1

Total environmental quality scores along each transect

transect	in the CBD	2 km away from the CBD	4 km away from the CBD
North	9	12	8
East	10	13	4
South	9	11	10
West	10	14	9

Fig. 1.6 for Question 1

Land use in two buildings in the CBD



Building B

Fig. 2.1 for Question 2

5

Using a velocity meter

Content removed due to copyright restrictions.

Table 2.1 for Question 2

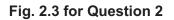
Results of velocity measurements

Method 1 (using a floating object)


		velocity (m/sec)				
	site	right side of channel	centre of channel	left side of channel	average	
upstream	1	0.2	0.6	0.6	0.5	
≜	2	0.2	0.5	0.1	0.3	
	3	0.5	1.5	0.9	1.0	
	4	0.6	1.6	0.3	0.8	
	5	1.3	1.5	1.6	1.5	
↓	6	1.0	1.4	1.1	1.2	
downstream	7	1.5	2.3	2.2	2.0	

Method 2 (using a velocity meter)

	velocity (m/sec)				
	site	right side of channel	centre of channel	left side of channel	average
upstream	1	0.6	0.9	0.7	0.7
†	2	0.6	1.0	0.8	0.8
	3	1.1	1.4	1.1	1.2
	4	1.6	2.0	1.5	1.7
	5	1.7	2.0	1.5	1.7
¥	6	1.7	2.3	1.9	2.0
downstream	7	2.0	2.4	1.9	2.1



Equipment used to measure river gradient (angle of slope)





clinometer



tape measure

Table 2.2 for Question 2

Results of angle of slope measurements

		angle of slope (°) measured over 10 m					
	site	measurement 1	measurement 2	measurement 3	measurement 4	average	
upstream	1	6	7	9	7	7	
↑	2	3	6	5	2	4	
	3	3	5	3	2	3	
	4	8	2	8	7	6	
	5	7	10	9	7	8	
¥	6	11	14	7	5	9	
downstream	7	8	6	6	9	7	

Note - average figures are to the nearest whole number

The boundaries and names shown, the designations used and the presentation of material on any maps contained in this question paper/insert do not imply official endorsement or acceptance by Cambridge Assessment International Education concerning the legal status of any country, territory, or area or any of its authorities, or of the delimitation of its frontiers or boundaries.

Permission to reproduce items where third-party owned material protected by copyright is included has been sought and cleared where possible. Every reasonable effort has been made by the publisher (UCLES) to trace copyright holders, but if any items requiring clearance have unwittingly been included, the publisher will be pleased to make amends at the earliest possible opportunity.

To avoid the issue of disclosure of answer-related information to candidates, all copyright acknowledgements are reproduced online in the Cambridge Assessment International Education Copyright Acknowledgements Booklet. This is produced for each series of examinations and is freely available to download at www.cambridgeinternational.org after the live examination series.

Cambridge Assessment International Education is part of the Cambridge Assessment Group. Cambridge Assessment is the brand name of the University of Cambridge Local Examinations Syndicate (UCLES), which itself is a department of the University of Cambridge.

© UCLES 2021

0460/42/INSERT/F/M/21